

HEALTHCARE FACILITIES

DEVELOPER

TRAMMELL CROW COMPANY

PROJECT DIRECTOR

ANNE L. CORBETT

ARCHITECTS

SHALOM BARANES ASSOCIATES

LANDSCAPE ARCHITECTS

NELSON BYRD WOLTZ





McMillan – Zoning Commission Submission







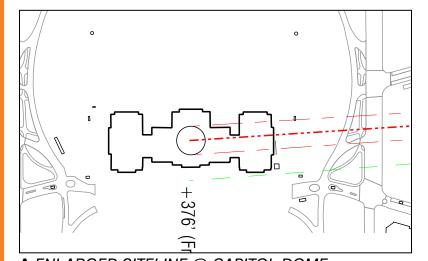
McMillan – Zoning Commission Submission

AFRH SITELINE STUDY (REVISED 115' MAX HEIGHT+NCPC SHIFT)





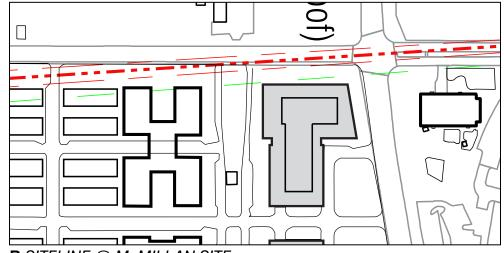
AFRH VIEWS (MASTER PLAN AUGUST 2008)




A ENLARGED SITELINE @ CAPITOL DOME



1. VIEW FROM SCOTT STATUE (VIEW OF CAPITOL BLOCKED BY TREES)

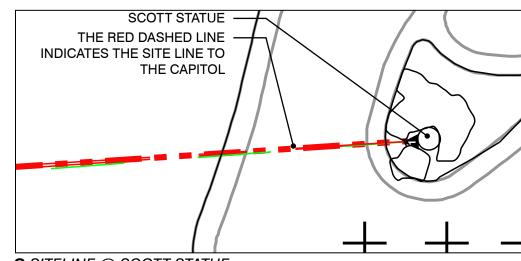


B SITELINE @ McMILLAN SITE

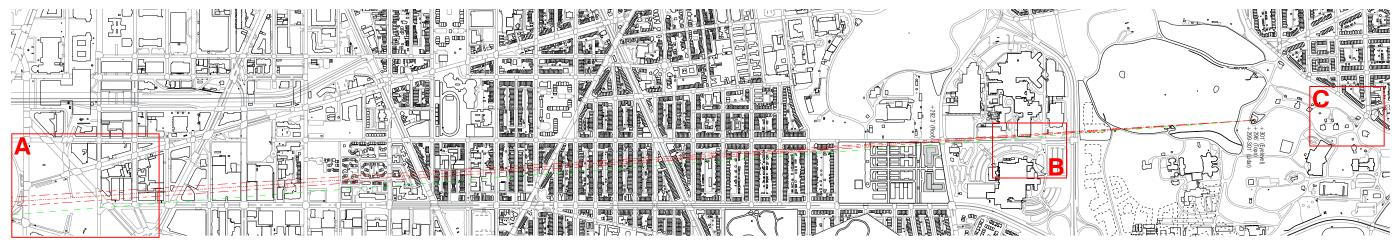


NOTE: IF THE CAPITOL DOME WERE VISIBLE THROUGH THE TREES, THE McMILLAN BUILDINGS WOULD FRAME THE DOME ON THE LEFT, SIMILAR TO HOW CHILDREN'S HOSPITAL CURRENTLY FRAMES IT ON THE RIGHT.

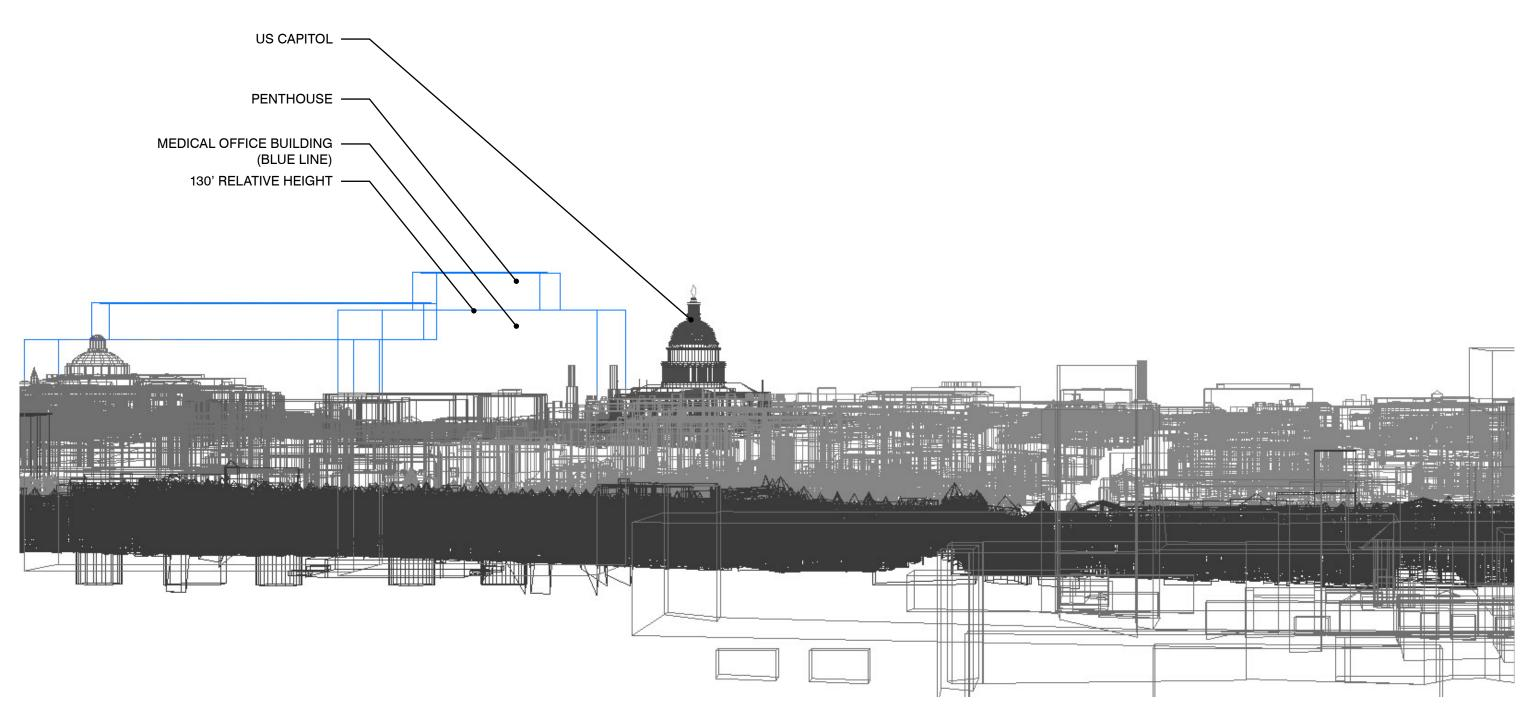
2. BUILDING HEIGHT RELATIONSHIP



C SITELINE @ SCOTT STATUE

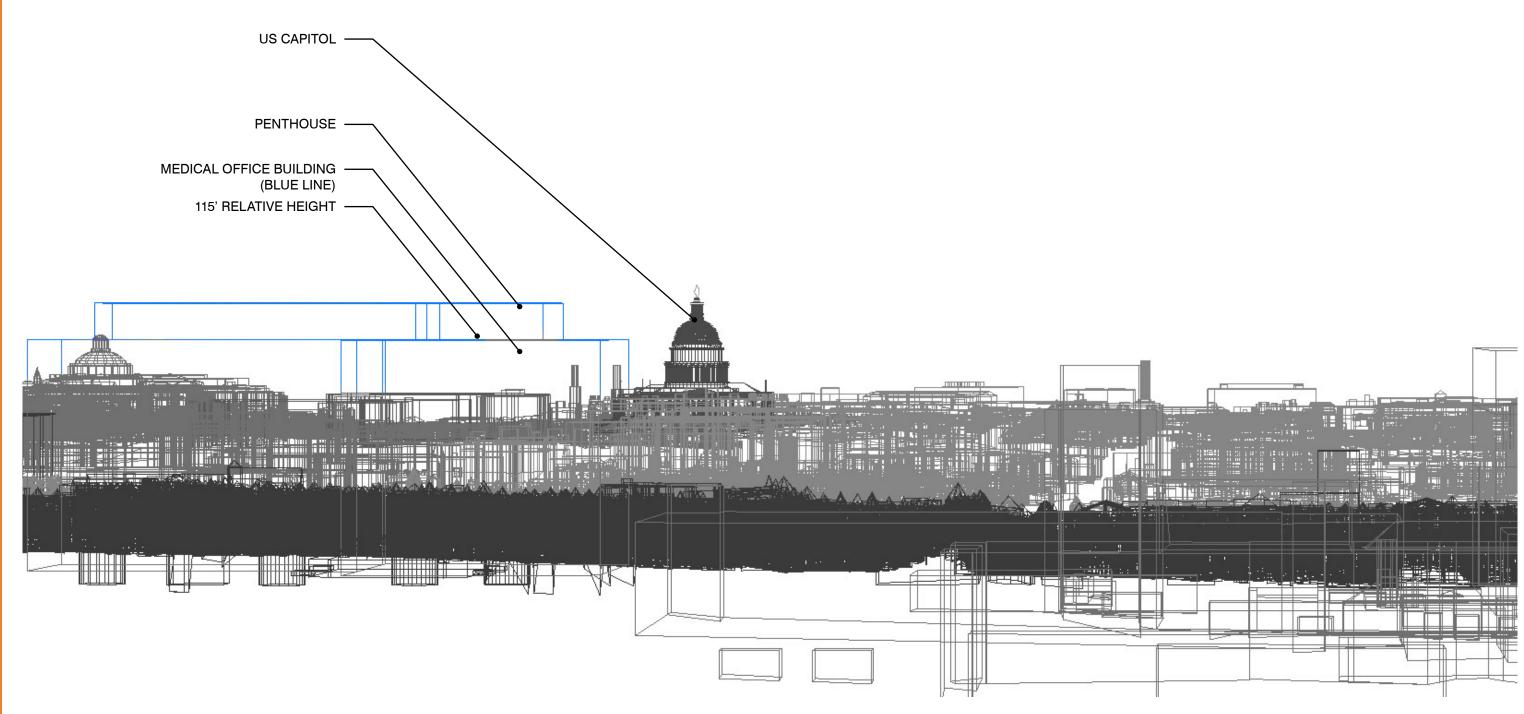


SITELINE FROM SCOTT STATUE TO THE CAPITOL DOME (LABELED VIEW 3 IN AFRH MASTER PLAN)



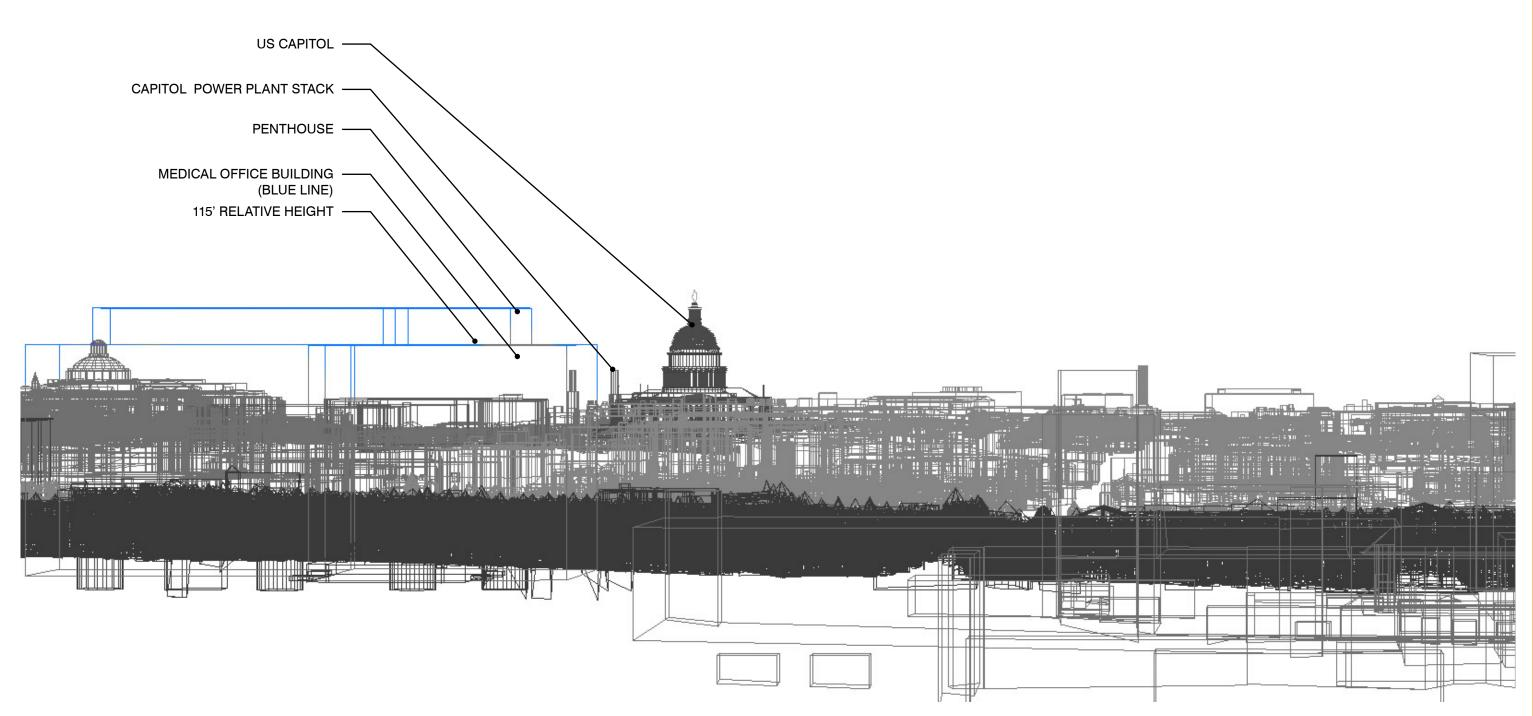
WIREFRAME PERSPECTIVE VIEW TAKEN FROM SCOTT STATUE @ 301'-0" ABOVE SEA LEVEL.

3D MODEL WAS CREATED BY CYBERCITY 3D, INC FOR THE DC GIS DEPARTMENT (OCTO) IN 2009. SBA HAS ADDED THE 3D MODEL OF THE MEDICAL OFFICE BUILDING.




WIREFRAME PERSPECTIVE VIEW TAKEN FROM SCOTT STATUE @ 301'-0" ABOVE SEA LEVEL.

3D MODEL WAS CREATED BY CYBERCITY 3D, INC FOR THE DC GIS DEPARTMENT (OCTO) IN 2009. SBA HAS ADDED THE 3D MODEL OF THE MEDICAL OFFICE BUILDING.



WIREFRAME PERSPECTIVE VIEW TAKEN FROM SCOTT STATUE @ 301'-0" ABOVE SEA LEVEL.

3D MODEL WAS CREATED BY CYBERCITY 3D, INC FOR THE DC GIS DEPARTMENT (OCTO) IN 2009. SBA HAS ADDED THE 3D MODEL OF THE MEDICAL OFFICE BUILDING.



3D model was created by cybercity 3d, inc for the DC GIS Department (OCTO) in 2009. SBA further confirmed the model with lidar data also created by cybercity 3d inc for the DC GIS Department. SBA has added the 3d model of the medical office building.




The aerial image to the right shows the location of Scott Statue. The red line is the view point used for the perspective view studies.

The NGS Data Sheet

See file dsdata.txt for more information about the datasheet.

PROGRAM	= datasheet95, VERSION = 8.5	
1	National Geodetic Survey, Retrieval Date = OCTOBER 2, 2014	
UA0016 ***********************************		
	DESIGNATION - FREEDOM	
	PID - UA0016	
	STATE/COUNTY- DC/DISTRICT OF COLUMBIA	
	COUNTRY - US	
	USGS QUAD - WASHINGTON WEST (1983)	
UA0016		
UA0016	*CURRENT SURVEY CONTROL	
UA0016		
UAUU16*	NAD 83(2011) POSITION- 38 53 23.31608(N) 077 00 32.61474(W)	ADJUSTED
UAUU16^	NAD 83(2011) ELLIP HT- 76.564 (meters) (06/27/12) NAD 83(2011) EPOCH - 2010.00	ADJUSTED
	NAVD 88 ORTHO HEIGHT - 108.7 (meters) 357. (feet)	CDC ODC
UA0016		GPS UBS
	NAVD 88 orthometric height was determined with geoid model	CECIDOS
		GEOID93
		GEOID12A
		COMP
		COMP
		COMP
		DEFLEC12A
UA0016		
	FGDC Geospatial Positioning Accuracy Standards (95% confidence	e, cm)
UA0016	Type Horiz Ellip Dis	st(km)
UA0016	Type Horiz Ellip Dis	
	NETWORK 0.97 3.53	
UA0016	MEDIAN LOCAL ACCURACY AND DIST (015 points) 1.07 3.70	20.06
	-	
	NOTE: Click here for information on individual local accuracy	
	values and other accuracy information.	
UA0016		
UA0016	The horizontal coordinates were established by GPS observations	
	and adjusted by the National Geodetic Survey in June 2012.	5
UA0016	and adjusted by the National Geodetic Survey in June 2012.	
	NAD 83(2011) refers to NAD 83 coordinates where the reference	
	frame has been affixed to the stable North American tectonic pl	late. See
	NA2011 for more information.	
UA0016		
	The horizontal coordinates are valid at the epoch date displaye	ed above
	which is a decimal equivalence of Year/Month/Day.	
UA0016		
	The orthometric height was determined by GPS observations and a	1
	high-resolution geoid model.	
UA0016	Photographs are socilable for this station	
UA0016.	Photographs are available for this station.	
	The X, Y, and Z were computed from the position and the ellipso	oidal ht
UA0016.	ine ii, i, and i were compaced from the posteron and the efficient	J1441 IIC.
	The Laplace correction was computed from DEFLEC12A derived defl	lections.
UA0016		
	The ellipsoidal height was determined by GPS observations	
	and is referenced to NAD 83.	

SBA used the NGS data for the survey medallion located at the base of the Statue of Freedom to locate the elevation of the US Capitol.



3D model created by Cybercity 3d, inc for the DC GIS Department (OCTO) in 2009 does not include the US Capitol for security reasons. SBA has compiled historic drawings of the US Capitol and used them to build a 3d model of the Capitol. The gray lines indicate the model overlayed onto the historic drawings.